STATE OF ALASKA DEPARTMENT OF NATURAL RESOURCES **DIVISION OF MINING, LAND AND WATER**

Land Sales and Contract Administration 550 W 7th Ave., Suite 640 Anchorage, AK 99501-3576 (907) 269-8594	☐ Northern Region 3700 Airport Way Fairbanks, AK 99709 (907) 451-2740	Southcentral Region 550 W 7th Ave., Suite 900C Anchorage, AK 99501-3577 (907) 269-8552		Souther 400 Will P.O. Juneau (907) 46	oughby, Box , AK 998	, #400 111020
--	--	---	--	---	----------------------------	------------------

APPLICATION FOR PURCHASE OR LEASE OF STATE LAND

Date		ADL # (assigned by DNR)
Applicant's Name City of Edna Bay	Doing business as:	
Mailing AddressP.O. Box EDB		
City/State/Zip Edna Bay/Ak/99950	E-Mail clerk@cityofed	dnabay.org
Message Phone () Work Phone (907)594	1-6300 Date of Birth	
Is applicant a corporation qualified to do business in Alaska?	yes no. Is the corporation	n in good standing with the
State of Alaska, Dept. of Commerce and Economic Development	t? ☐ yes ☐ no.	
Is applicant 18 years or older? X yes no. Are yo	ou applying for a 🗌 lease or 🔲 s	sale?
What kind of lease or sale are you applying for? X Tideland;	☐ Public/Charitable Use; ☐ (Grazing; 🗌 Millsite;
☐ Negotiated; ☐ Competitive; ☐ Non-Cor	npetitive;	
If a lease, how many years are you applying for? years. ((55 years Max.)	
Legal Description: Lot(s)Block/Tract #	Survey/Subdivision_ATS	<u> 1309</u>
Other: Complete description located in Development Plan Na	rrative	
Meridian Copper River Township 68 South , Range 76	East_, Section(s) 23	_Acres 8.8
Municipality_ City of Edna Bay LORAN Re	ading (optional)	
Geographic Location: Edna Bay, Kosciusko Island, Alaska		
What is the proposed use of and activity on the state land?This	s application is for a conveyance	of the tide and submerged
lands where the Edna Bay Harbor is located. The harbor is curr	ently authorized under the DOT&	PF ILMA ADL 104317.
Are there any improvements on the land now? \boxtimes yes \square no . If	yes, who owns the improvements	s, and what is the
estimated value? DOT&PF owns the existing harbor, estimated at \$500,000.		
If yes, describe any existing improvements on the land. Small bo		
Are there any improvements or construction planned? X yes		
DOT&PF plans to upgrade the facility in 2020 because the existi	· ·	
State the proposed construction date: as early as March 2020; estim		
Name and address of adjacent land owners and, if you are ap	•	
upland owners: Michael and Dee Anna Brown, 259Hunt Road, Port Angeles \		·
Are you currently in default on, or in violation of, any purchase department under 11 AAC? yes no. Within the past this purchase contract, lease, permit or other authorization issued to ye	ree years, has the department for	
Non-refundable application fee: See current Director's Order	for applicable fees	Date Stamp:

(Fee may be waived under 11 AAC 05.020.)

Page 1

ed the land before statehood); ning other state land; a building and used the land for business); nization organized to operate a cemetery, exempt homeowners' association); society operated for charitable, religious, or a youth encampment); icensed public utility); required for private development);
detailing your qualifications under each
es no. If yes, under what provision of
other (please explain).
Date
City Clerk
Title

NOTICE TO APPLICANT:

- * For applications filed by a municipality under AS 38.05.810, if there is a remaining entitlement of the municipality under AS 29.65, land transferred under AS 38.05.810 shall be credited toward fulfillment of the entitlement.
- * Construction may not commence until approval is granted by lessor.
- * This application will not be considered unless it is accompanied by the appropriate filing fee and completed in full. THE FILING FEE WILL NOT BE REFUNDED NOR IS IT TRANSFERABLE. All checks are to be made payable to the Department of Natural Resources.
- * Include a 1:63,360 USGS map showing location of proposed activities in relation to survey monumentation or fixed geographical features which fully illustrates your intended use, including the location of buildings and improvements and access points, labeled with all dimensions, and a development plan providing a complete list of proposed activities.
- * The applicant may be required to deposit a sum of money sufficient to cover the estimated cost of survey, appraisal, and advertising. If the land is sold or leased to another party, the deposit will be returned to the applicant.
- * The filing of this application and payment of the filing fee vests the applicant with no right or priority in the lands applied for. It is merely an expression of the desire to purchase or lease a parcel of land when and if it becomes available. Filing an application serves the purpose of notifying the state that an individual is interested in purchasing or leasing land. It is not a claim, nor does it in any way obligate the state to sell or lease land.
- * If the application is for use in conjunction with a guide/outfitter operation, include proof of a guide/outfitter certification for the use area.
- * If the application is for a commercial fish camp, include a copy of your limited entry permit or an interim-use salmon set net permit.
- * If applying for a senior citizen discount, include form 102-1042.
- * AS 38.05.035(a) authorizes the director to decide what information is needed to process an application for the sale or use of state land and resources. This information is made a part of the state public land records and becomes public information under AS 40.25.110 and 40.25.120 (unless the information qualifies for confidentiality under AS 38.05.035(a)(8) and confidentiality is requested, AS 43.05.230, or AS 45.48). Public information is open to inspection by you or any member of the public. A person who is the subject of the information may challenge its accuracy or completeness under AS 44.99.310, by giving a written description of the challenged information, the changes needed to correct it, and a name and address where the person can be reached. False statements made in an application for a benefit are punishable under AS 11.56.210. In submitting this form, the applicant agrees with the Department to use "electronic" means to conduct "transactions" (as those terms are used in the Uniform Electronic Transactions Act, AS 09.80.010 AS 09.80.195) that relate to this form and that the Department need not retain the original paper form of this record: the department may retain this record as an electronic record and destroy the original.

AS 38.05.825 Statement of Eligibility

The City of Edna Bay is pursuing a conveyance for eligible tidelands in Edna Bay. The tidelands are within the boundaries of Edna Bay, use of the land would not reasonably interfere with navigation or public access, the land is not subject to a shore fisheries lease, the land is designated Public Facilities per the Prince of Wales Island Area Plan, and the land is required for the accomplishment of a public development approved by the City of Edna Bay (see attached City of Edna Bay Resolution No. #2019-18).

STATE OF ALASKA DEPARTMENT OF NATURAL RESOURCES DIVISION OF MINING, LAND AND WATER

Contract Administration 550 W 7th Ave., Suite 64 Anchorage, AK 99501-38 (907) 269-8594	0 3700 576 Fair	thern Region O Airport Way banks, AK 99709) 451-2740	550 W 71	ntral Region th Ave., Suite 900C ge, AK 99501-3577 9-8552		Southeast F 400 W Suite #400 P.O. Box 11 Juneau, AK (907) 465-34	illoughby, 1020 99801
,	APPLICANT	ENVIRONME	NTAL RISI	K QUESTIONN	AIRE	=	
The purpose of this question to help identify the level of eand Water's evaluation of each is an environmental risk from	environmental i environmental i	risk that may be a risk for the propos	ssociated with sed activity do	the proposed actives not imply that the	ity. T	he Division	of Mining, Land
Through this analysis, you consult with an environmen			mental risks th	at you did not know	w abo	out. If so, y	ou may want to
City of Edna Bay							
Applicant's Name			Doing Busines	s As			
P.O. Box EDB				Edna Bay		AK	99950
Address				City		State	Zip
(907)594-6300 ()	clerk@cityofed	Inabay.org	Tyler Poelstra			
Message Phone W	ork Phone	E-Mail		Contact Person			
A conveyance is requested ILMA (ADL 104317). DOT public development project	ed for the existi			<u> </u>			
In the course of your proportoxic and/or hazardous mat				sport, dispose of, o	r othe	erwise come	e in contact with
If yes, please list the substa	ances and the a	associated quanti	ties. Use a se	parate sheet of pap	er, if	necessary.	

If the proposed activities involve any storage tanks, either above or be tank. Please use a separate sheet of paper, if necessary, and, where a	
a. Where will the tank be located?	
b. What will be stored in the tank?	
c. What will be the tank's size in gallons?	
d. What will the tank be used for? (Commercial or residential purposes?	
e. Will the tank be tested for leaks?	
f. Will the tank be equipped with leak detection devices? Yes \(\square\$ No [If yes, describe:
Do you know or have any reason to suspect that the site may have been lf yes, please explain:	
I certify that due diligence has been exercised and proper inquiries mad foregoing is true and correct to the best of my knowledge.	e in completing this questionnaire, and that the
Applicant	Date

AS 38.05.035(a) authorizes the director to decide what information is needed to process an application for the sale or use of state land and resources. This information is made a part of the state public land records and becomes public information under AS 40.25.110 and 40.25.120 (unless the information qualifies for confidentiality under AS 38.05.035(a)(9) and confidentiality is requested). Public information is open to inspection by you or any member of the public. A person who is the subject of the information may challenge its accuracy or completeness under AS 44.99.310, by giving a written description of the challenged information, the changes needed to correct it, and a name and address where the person can be reached. False statements made in an application for a benefit are punishable under AS 11.56.210.

Development Plan Narrative

Edna Bay Harbor

Background

The Edna Bay Harbor is nearing the end of its useful life and is in need of replacement. The harbor is the sole access point to the community which relies on vessels and seaplanes alike for both general transportation and delivery of goods. In 2020, the Alaska Department of Transportation and Public Facilities (DOT&PF) intends to upgrade the small boat harbor which is currently authorized under an Interagency Land Management Assignment with DNR (ADL 104317). The City of Edna Bay is applying for conveyance of the parcel in pursuit of that public development project and subsequent transfer of the facility.

• Legal description.

Alaska Tidelands Survey ATS 1309 located within Section 23, Township 68 South, Range 76 East, Copper River Meridian containing 5.53 acres more or less, according to the survey plat filed in the Ketchikan Recording District on July 29, 1986 as Plat #86-54.

Also Including:

Beginning at corner number 4 of Alaska Tidelands Survey 1309; thence S 60°00'00"E, 449.94 feet along the south line of Alaska Tidelands Survey 1309 to corner number 3 of said survey; thence S 30°00'00"W, 250.00 feet; thence N 60°00'00"W, 525.00 feet; thence N 30°00'00"E, 400.00 feet; thence S 60°00'00"E, 75.06 feet to the west line of Alaska Tidelands Survey 1309; thence following said west line S 30°00'00"W, 150.00 feet to the point of beginning. This additional parcel containing approximately 3.27 acres was added to incorporate a floating steel pipe breakwater and associated anchors.

• Terrain/ground cover.

The requested site is located on state submerged lands within Edna Bay. The proposed parcel is generally composed of sand and gravel sediments overlying relatively shallow bedrock.

• Access.

The site can be accessed via Edna Bay by boat or plane.

• Buildings and other structures.

There is an existing small boat harbor, seaplane float, and breakwater. DOT&PF proposes to upgrade the harbor float, seaplane float, and breakwater in 2020.

• Power Source.

Not applicable.

• Waste types, waste sources, and disposal methods.

Not applicable.

• Hazardous substances.

Not applicable.

• Water Supply.

Not applicable.

• Parking areas and storage areas.

Not applicable.

• Number of people using the site.

Local residents and others travelling to and from Edna Bay use the harbor.

• Maintenance and operations.

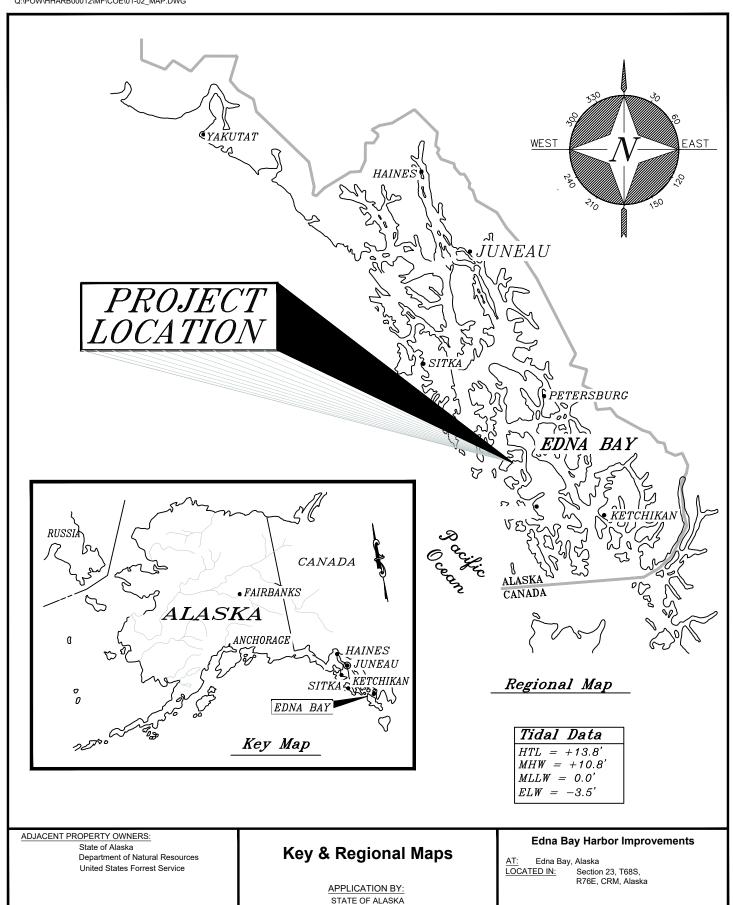
The City of Edna Bay currently acts as the authorized agent for the DOT for joint management and maintenance of the public access approach and gangway, transient harbor, and float plane float facilities. With the conveyance and subsequent transfer of the facility, the City will take over management and maintenance.

• Closure/reclamation plan.

The City is seeking a conveyance as the site is intended to be used long-term. A reclamation plan is not applicable.



WATER BODIES: Edna Bay, Davidson Inlet



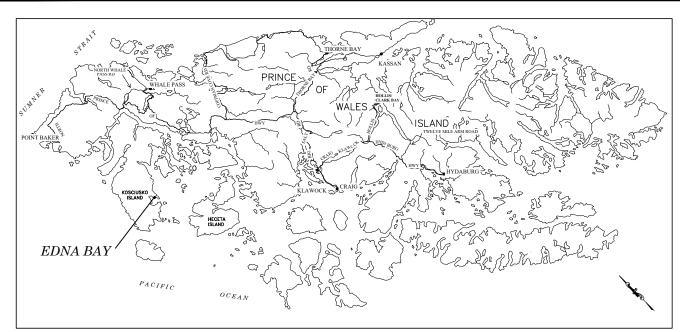
DEPT. OF TRANSPORTATION & PUBLIC FACILITIES

SOUTHCOAST REGION

_8

SHEET 1 OF

DATE: February 19, 2020



LOCATION MAP



VICINITY MAP

ADJACENT PROPERTY OWNERS:

State of Alaska
Department of Natural Resources
United States Forrest Service

WATER BODIES: Edna Bay, Davidson Inlet

Vicinity & Location Maps

APPLICATION BY:

STATE OF ALASKA

DEPT. OF TRANSPORTATION & PUBLIC FACILITIES

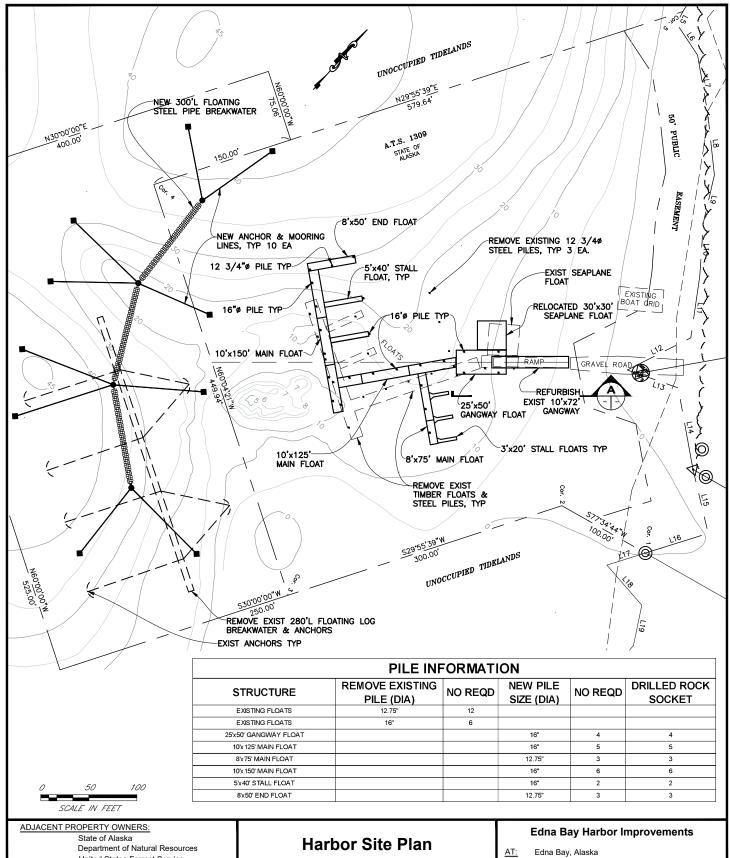
SOUTHCOAST REGION

Edna Bay Harbor Improvements

AT: Edna Bay, Alaska

LOCATED IN: Section 23, T68S, R76E, CRM, Alaska

DATE: February 19, 2020 SHEET 2 OF 8



United States Forrest Service

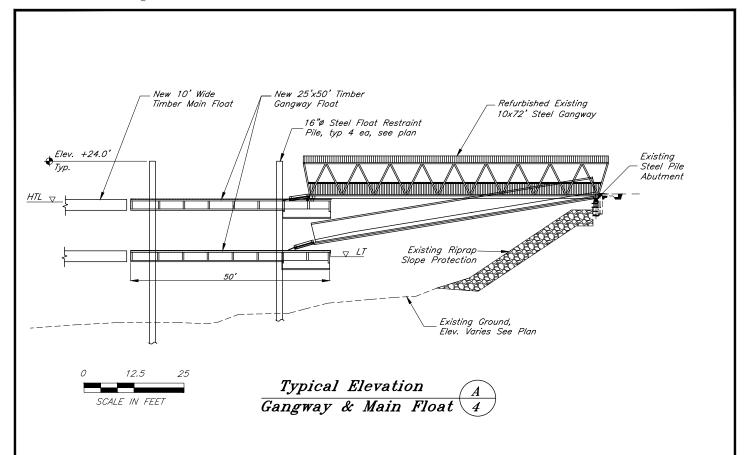
WATER BODIES: Edna Bay, Davidson Inlet

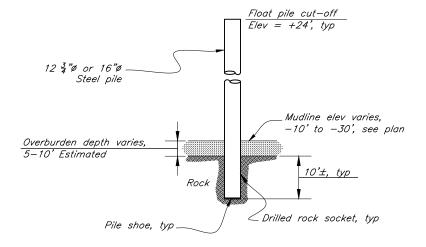
APPLICATION BY: STATE OF ALASKA DEPT. OF TRANSPORTATION & PUBLIC FACILITIES SOUTHCOAST REGION

LOCATED IN: Section 23, T68S,

R76E, CRM, Alaska

8 SHEET 3 OF DATE: February 19, 2020





<u>Typical Pile Socket Detail</u>

NTS

ADJACENT PROPERTY OWNERS:

State of Alaska Department of Natural Resources United States Forrest Service

WATER BODIES: Edna Bay, Davidson Inlet

Gangway & Main Float Elevation Pile Socket Detail

APPLICATION BY:

STATE OF ALASKA

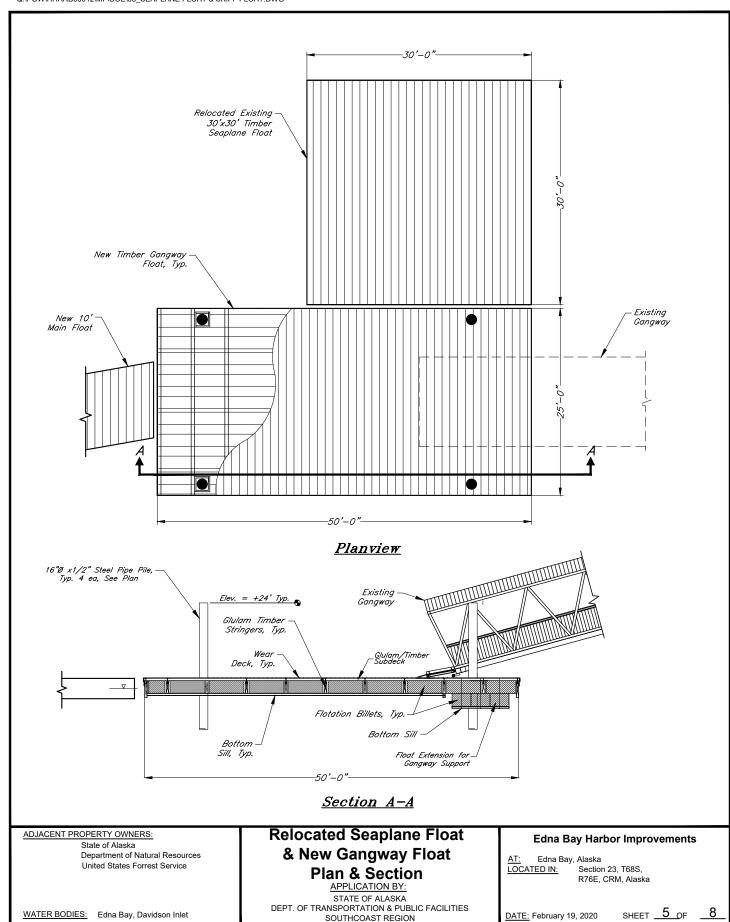
DEPT. OF TRANSPORTATION & PUBLIC FACILITIES

SOUTHCOAST REGION

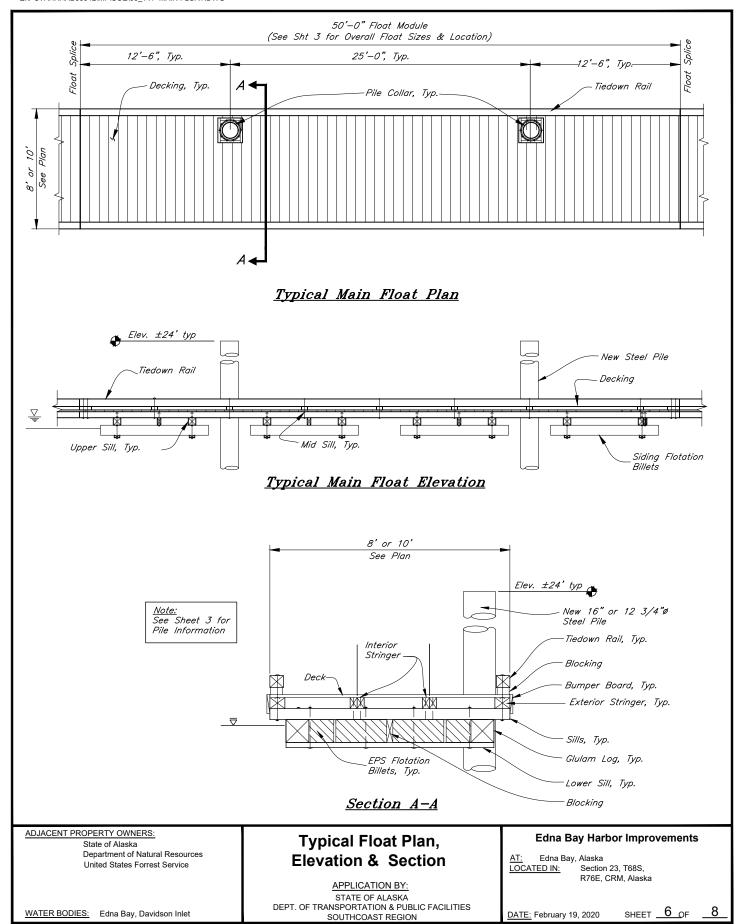
Edna Bay Harbor Improvements

<u>AT:</u> Edna Bay, Alaska <u>LOCATED IN:</u> Section 23, T68S, R76E, CRM, Alaska

<u>DATE:</u> February 19, 2020 SHEET <u>4</u> OF <u>8</u>

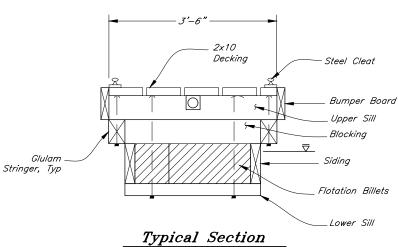


WATER BODIES: Edna Bay, Davidson Inlet

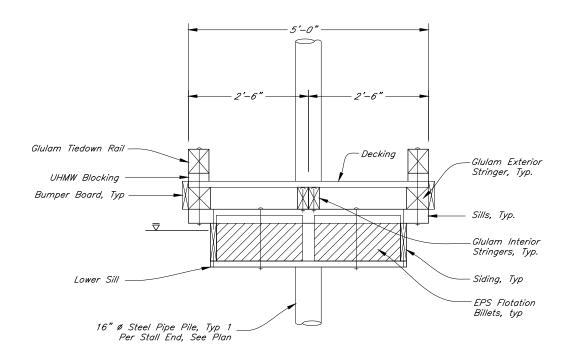


SHEET 6 OF

DATE: February 19, 2020



Typical Section
3.5'W x 20'L
Timber Stall Float
(3 Ea Reqd)



Typical Section

5'W x 40'L Timber Stall Float (2 Reqd)

ADJACENT PROPERTY OWNERS:

State of Alaska Department of Natural Resources United States Forrest Service

WATER BODIES: Edna Bay, Davidson Inlet

Stall Float Typical Sections

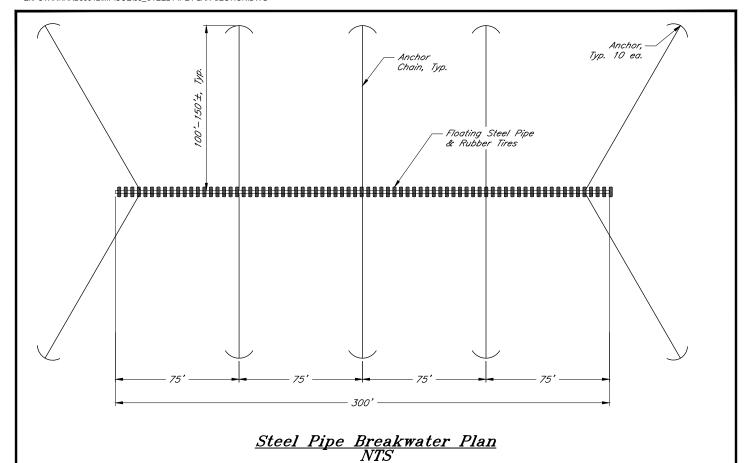
APPLICATION BY:
STATE OF ALASKA
DEPT. OF TRANSPORTATION & PUBLIC FACILITIES
SOUTHCOAST REGION

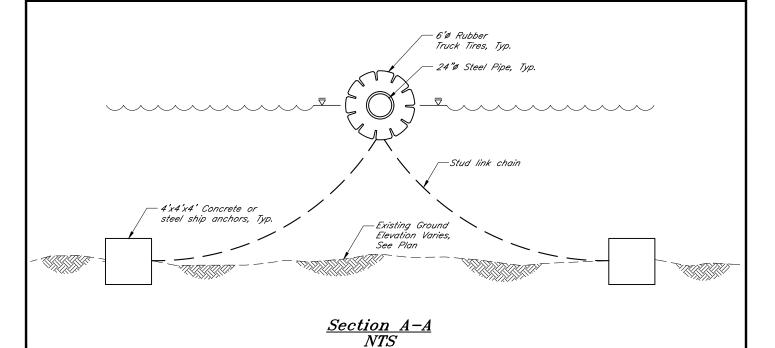
Edna Bay Harbor Improvements

AT: Edna Bay, Alaska

LOCATED IN: Section 23, T68S,
R76E, CRM, Alaska

DATE: February 19, 2020 SHEET 7 OF 8





ADJACENT PROPERTY OWNERS:

State of Alaska Department of Natural Resources United States Forrest Service

WATER BODIES: Edna Bay, Davidson Inlet

Steel Pipe Floating Breakwater Plan & Section

APPLICATION BY:
STATE OF ALASKA
DEPT. OF TRANSPORTATION & PUBLIC FACILITIES
SOUTHCOAST REGION

Edna Bay Harbor Improvements

AT: Edna Bay, Alaska

LOCATED IN: Section 23, T68S,
R76E, CRM, Alaska

DATE: February 19, 2020 SHEET 8 OF 8

STANDARD NOTES

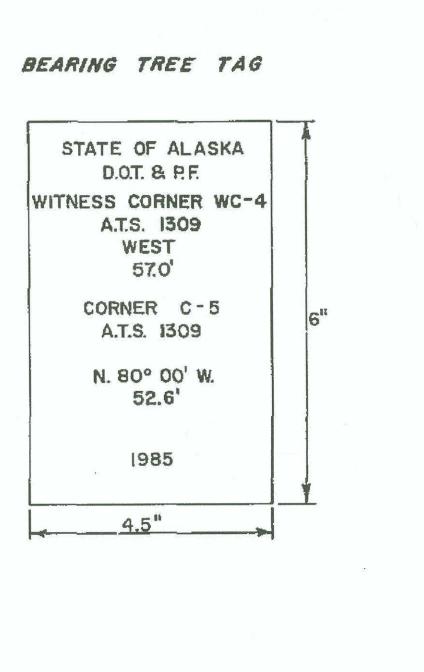
- i. This survey was accomplished in accordance with Special Survey Instructions No. 1309.
- 2. All bearings shown are true bearings as oriented to the basis of bearing, and distances shown are reduced to norizontal field distances.
- 3. Pecord bearings and distances of A.S.L.S. 81-116 are who an in parentheses when frund different fr m talues established for tits agreev.

ALASKA TIDELANDS SURVEY 1309

EAST EDNA BAY HARBOR

WITHIN PROTRACTED SEC. 23

T.68S., R.76 E., COPPER RIVER MERIDIAN, ALASKA



MON.		BEARING	DIST.	DESCRIPTION
WCC-4	ľ	N 14°45'E	44.7'	24" CEDAR
	2	N 43°00'E	33.5'	24" CEDAR
	3	EAST	57.0'	24" CEDAR
C-5	1	N 10°00'E	34.6	24" CEDAR
	2	N 49°00'E	23.4	24" CEDAR
	3	S 80°00'E	52.6	24" CEDAR
		NOTE : THE SAME E	EARING TH	EES WERE USED FOR
		EACH MONUN	MENT.	

HORIZONTAL CONTROL

The basis of bearing is the record bearing of N77°45'00"E between monuments 18 & 19 of ASLS 81-116. The basis of coordinates is the tie to Monument 18, es computed from the plat for ASLS81-116.

VERTICAL CONTROL

Vertical Control is based upon two sets of tidal observations taken on November 30, 1985 and July 31, 1985 using the official tide tables and corrections for Edna Bay. The meander line was established by field survey on July 31, 1985.

' TIDAL DATUM	
BASED ON N.O.S. TIDAL DATUM - 1946	Feet
Highest tide (estimated)	14.5
Mean higher high water	10.80
Mean high water	10.00
Half tide level	5.70
Hean low water	1.40
Mean lower low water	0.00
Lowest tide (estimated)	-4.0

1. N 40° 30'46" E -- 78.15

16. S 55° 13'35" E --

17. S 30° 42'40" W --

12. S 33° 35'49" E -- 64.69 26. S 24° 49'11" E -- 37.90 13. S 21° 16'13" W -- 74.15 27. S 56° 25'46" W -- 58.35 14. N 67° 27'17" E -- 56.14

22. S 7° 47'14" W -- 37.96

23. N 84° 02'14" E -- 75.51

24. S 17" 42'49" E -- 133.68

25. S 43° 48'25" W -- 29.34

, 2. N 81° 10'08" E -- 198.86

6. 5 14° 01'02" E -- 14.05

7. S 75° 26'12" E -- 39.55

8. S 51° 47'22" E -- 61.48

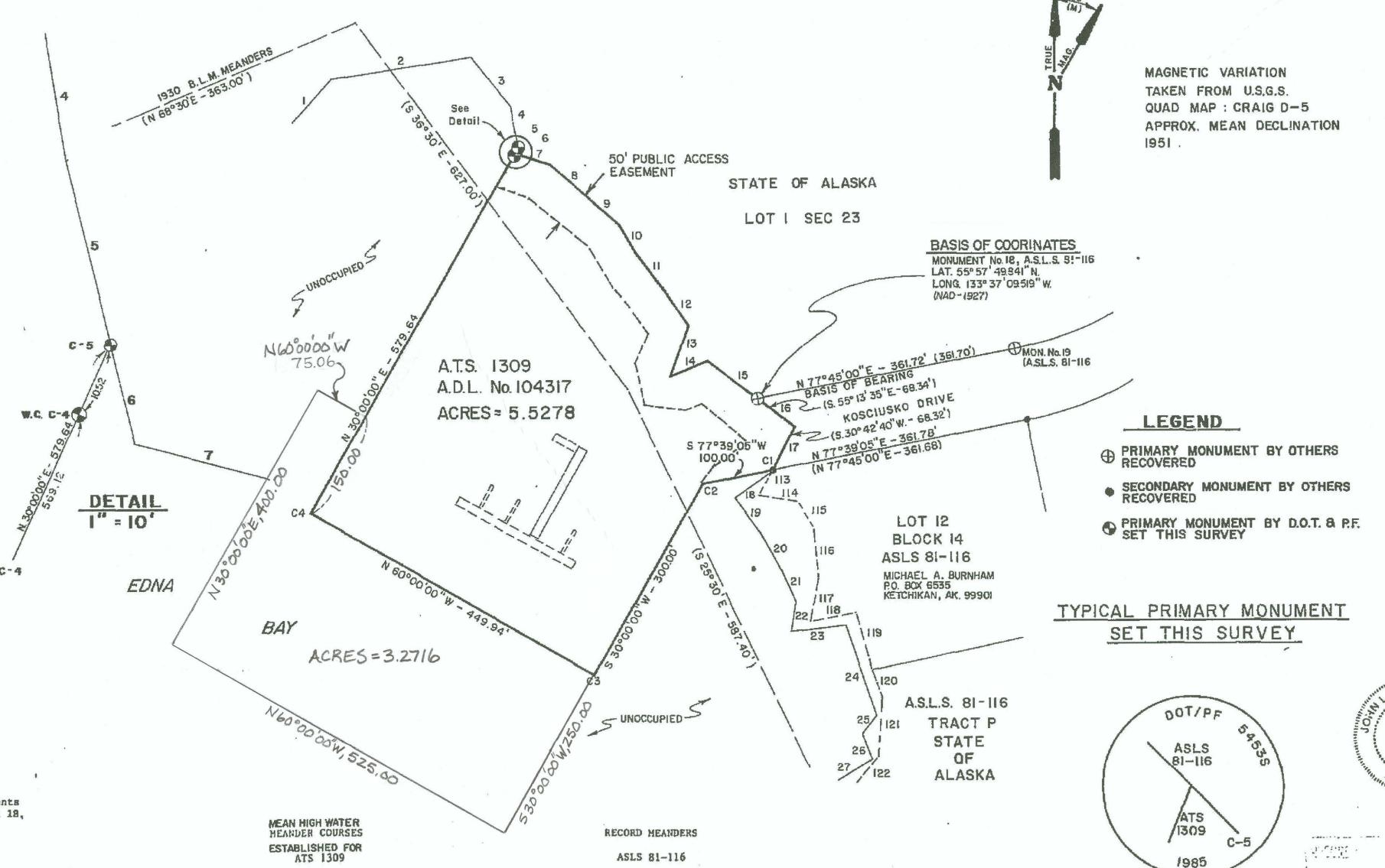
9. S 48" 04'44" E -- 64.61

10, S 28" 52'51" E -- 50.99

11. S 38° 01'36" E -- 56.14

S 14" 01'.02" E ---

3. S 37° 41'46" E --



'113. 5 30° 42'40" W -- 42.02;

114. S 82* 57'42" E -- 55.32

115. S 30° 13'36" E -- 42.67

116. S 3° 26'28" E -- 71.11

117. 5 · 8 * 13 53" W -- 57.60

118. N 79, 42'32" E -- 62.40

119. S 17° 00'18" E - 84.31

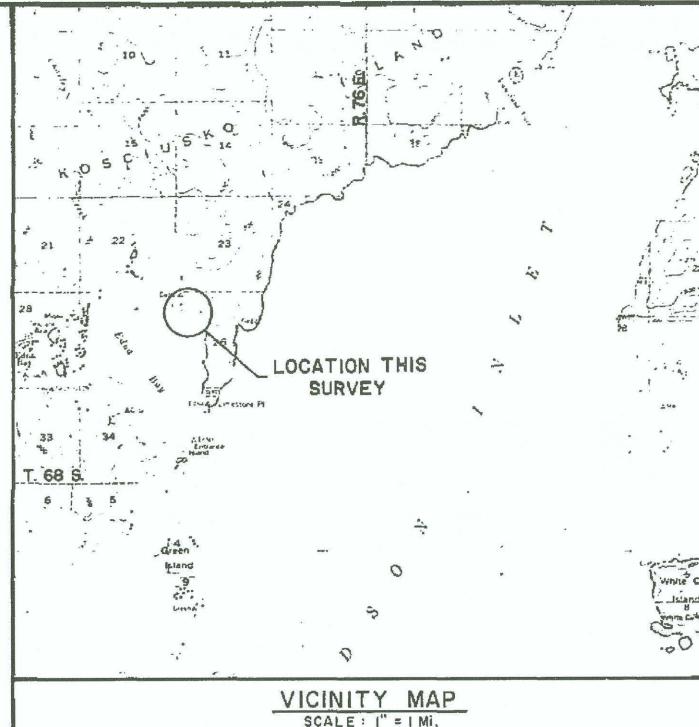
120. S 17° 00'18" E - 41.45

121. S 4° 19'55" W - 80.07 _122. S 39". 02'41" W -- 48.41 SURVEYOR'S CERTIFICATE

Date 6/5/86

I hereby certify that I am properly registered and licensed to practice land surveying in the State of Alaska, that this plat represents a survey made by me or under my direct supervision, that the monuments shown hereon actually exist as described, and that all dimensions and other details are correct.

. Registration Number <u>5453-5</u>



SCALE : I" = I Mi.

SOURCE : U.S.G.S. ALASKA QUADRANGLE - CRAIG D-5, 1951 (MINOR REVISIONS 1963)

CERTIFICATE OF OWNERSHIP AND DEDICATION

I, the undersigned, hereby certify that I am the Director, Division of Geological and Geophysical Surveys, and that the State of Alaska is the owner of A.T.S. 1309 as shown hereon. I hereby approve this survey and plat for the State of Alaska, and dedicate for public or private use as noted. all easement, public utility areas, and right-of-way as shown and described

7-14-86

Division of Geological and Geophysical Surveys


NOTARY'S ACKNOWLEDGEMENT

OFFICIAL SEAL STATE OF ALASKA NOTARY PUBLIC LYHN HANSMEYER

Notary//Public for Alaska//-28-85

CERTIFICATE OF APPLICANT I hereby certify that I am the legal applicant of the property shown and I hereby approve this plat of survey.

Director, S.E. Region, DOTSPF



I METER = 3.280833 U.S. SURVEY FEET

KETCHIKAN RECORDING DISTRICT

NAME OF SURVEYOR DATE OF SURVEY Seginning | 11/30/83 DOT & RE Ending 7/31/85 STATE OF ALASKA DEPARTMENT OF NATURAL RESOURCES DIVISION OF GEOLOGICAL AND GEOPHYSICAL SURVEYS ANCHORAGE, ALASKA

ALASKA TIDELANDS SURVEY 1309

WITHIN PROTRACTED SEC. 23 T.685.,R.76E.,COPPER RIVER MERIDIAN,ALASKA

RJHAM FILE NO. ATS-1309

KETCHIKAN 86-54

CITY OF EDNA BAY

Resolution No. #2019-18

A RESOLUTION OF THE CITY OF EDNA BAY COUNCIL, EDNA BAY, ALASKA, TO ENTER INTO AN AGREEMENT WITH THE STATE OF ALASKA, DEPARTMENT OF TRANSPORTATION AND PUBLIC FACILITIES TO ACCEPT OWNERSHIP OF THE EDNA BAY FLOAT HARBOR FACILITY FOR STATE DEFERRED MAINTENANCE FUNDS (\$1,000,000).

Whereas, the State of Alaska designed and built many of the public harbor facilities in Alaska's communities; and

Whereas, the State of Alaska, Department of Transportation and Public Facilities (DOT&PF), owns the Edna Bay Float harbor facility (the harbor facility); and

Whereas, under DOT&PF ownership, the maintenance and repair of this harbor facility was minimal; and

Whereas, Alaska Statute 35.10.120 provides for the sale of harbor facilities to incorporated areas, so that they may enforce municipal ordinances and legally assess fees to meet maintenance and operational costs; and

Whereas, the harbor facility is within the City of Edna Bay's municipal boundaries; and

Whereas, the Edna Bay Float harbor facility consists of a rubble mound approach, a gangway, a grid, a harbor float, and a seaplane float; and

Whereas, the city may establish ordinances, regarding harbor usage rules, procedures, a harbor fees structure, and a harbor staff to inspect and maintain its harbors; and

Whereas, the City of Edna Bay is willing to assume financial and maintenance responsibly for its ownership role; and

Whereas, the DOT&PF is willing to provide (a not to exceed amount) of \$1,000,000 in harbor deferred maintenance funds for the Edna Bay Float replacement project (the project); and

Whereas, the city will accept the transfer of ownership and maintenance responsibilities at the above harbor facility after construction on the above project is substantially complete.

NOW THEREFORE BE IT RESOLVED that the City Council of the City of Edna Bay authorizes the Mayor to sign and enter in to any legal documents, including contracts and memorandums of agreements, with the State of Alaska, Department of Transportation and Public Facilities for the DOT&PF Edna Bay Float replacement project;

AND BE IT FURTHER RESOLVED that once the DOT&PF Enda Bay Float replacement project is substantially complete the City Council of the City of Edna Bay authorizes the Mayor to sign all transfer documents, for example a Bill of Sale, forthwith with the State of Alaska,

Model Resolution:

Department of Transportation and Public Facilities signifying the transfer of ownership of the Edna Bay Float harbor facility to the City of Edna Bay.

PASSED AND ADOPTED BY A DULY CONSTITUTED QUORUM OF THE CITY COUNCIL OF THE CITY OF EDNA BAY, THIS 14th DAY OF January , 2019. 2019.

Printed name, Clerk

Printed name, Mayor

leather Richter